

Journal of Tropical Biodiversity and Biotechnology Volume 08, Issue 03 (2023): jtbb77888 DOI: 10.22146/jtbb.77888

## **Research Article**

## Herbaceous Diversity in the *Gumuk* Ecosystem in Ledokombo District-Jember Regency with Varied Land Use Type

#### Wiwin Maisyaroh<sup>1,2</sup>\*, Luchman Hakim<sup>3</sup>, Sudarto<sup>4</sup>, Jati Batoro<sup>3</sup>

 Departement of Biology Education, FTIK UIN KHAS Jember, Jl. Mataram 01 Mangli Jember 68136, East Java Indonesia.
Doctoral Program Biology Departement, Faculty of Mathematics and Natural Sciences, Brawijaya University. Jl. Veteran Ketawanggede Lowokwaru Malang 65145, East Java, Indonesia.

3)Biology Departement, Faculty of Mathematics and Natural Sciences, Brawijaya University. Jl. Veteran Ketawanggede Lowokwaru Malang 65145, East Java, Indonesia.

4)Departement of Soil Science, Faculty of Agriculture, Brawijaya University. Jl. Veteran Ketawanggede Lowokwaru Malang 65145, East Java, Indonesia.

\*Corresponding author, email: mynajla11@gmail.com

## **Keywords**:

herbaceous, diversity *Gumuk* ecosystem landscape unique. **Submitted:** 21 September 2022 **Accepted:** 19 May 2023 **Published:** 27 September 2023 **Editor:** Ardaning Nuriliani

## ABSTRACT

Gumuk is a unique landscape in Jember Regency resulting from the eruption of Mount Raung that can provide ecosystem services through its ecological functions. Increased mining activity in Gumuk and land-use changes can lead to a decline in biodiversity and affect ecosystem services. This study aims to determine the diversity of herbaceous in the Gumuk ecosystem. Conducted in January - March 2021 in Ledokombo District, Jember Regency. The spatial distribution of Gumuk was carried out using GIS. Herbaceous sampling was carried out using 2x2 plots on three types of Gumuk utilisation, namely mixed gardens, sand mining, and stone mining. The results showed that there were 136 Gumuk in Ledokombo District. One hundred twenty herbaceous species (49 families) were found in all types of Gumuk. Mixed gardens have the highest species diversity (109 species, 49 families) compared to other types. Digitaria sanguinalis (L.) Scop. has high dominance in all types. Species dominance showed a moderate category for all types of Gumuk (D = 0.07). Community complexity in all types was in the high class (D' = 0.90) and species diversity was in the high class (H' = 3.25). Evenness index  $\in$  was different in the three types of Gumuk; in mixed gardens, the evenness of species was lower (0.23) than the other two types.

Copyright: © 2023, J. Tropical Biodiversity Biotechnology (CC BY-SA 4.0)

## **INTRODUCTION**

Landscape changes can impact ecological communities (Turner et al. 2001), such as the loss of natural ecosystems that can cause vulnerability to some species, especially those who are sensitive to change (Gustafson 2002). The exposure to biodiversity can occur due to changes in the interrelationships between landscape elements and could lead to biodiversity extinction in a long run (Indrawan et al. 2007; Horvath 2019). The effects to ecosystem services are due to differences in agricultural production and hydrological systems, and changes in soil properties (Hasan et al. 2020).

Jember Regency, East Java, has a unique landscape including thou-

sands of small hills (hillocks) as a geological phenomenon, resulted from Mount Raung activities. This small hill is called *Gumuk* by the local community and spread across all sub-districts in Jember, particularly in the Ledokombo district. The height of *Gumuk* is less than 60 meters (Bemmelen 1949) and this is in line with the classification of landforms as wavy topography/sloping hill or small hill (Zuidam & Cancelado 1979). Geologically, *Gumuk* is an example of the ruins of a young volcanic cone on the western side of a volcano that is less stable (Bemmelen 1949). It has economic, social, cultural, and ecological values for a geological formation. Moreover, *Gumuk* also plays a role as habitat for various types of plants and feeding ground for birds as well as corridor in migration. The study of bird diversity in the Gumuk ecosystem shows a moderate level (Maisyaroh et al. 2021), indicating that the *Gumuk* ecosystem has potential as a bird habitat even though it has a low diversity of trees.

Currently, the exploitation of *Gumuk* in Jember for mining is increasing. The sand and stone of *Gumuk* are mined for the community's economy activities (Bemmelen 1949). Unfortunately, most mining activities are illegal. This is related to the private ownership status of *Gumuk* and some even become a joint ownership. *Gumuk* can become a source of local wealth for both economic and ecological interests. However, high exploitation is unavoidable, so in the long term, the loss of *Gumuk* and the change of land use will have ecological impact (Hasan et al. 2020), including the decrease in biodiversity. As we know, each species has a different response to disturbance (Newbold et al. 2020). Landscape changes due to mining activities can affect vegetation and hydrogeology (Ikhsan et al. 2019). In addition, the land conversion also contributes to the reduction of green open space which can affect the microclimate (Indrawan et al. 2007).

The diversity of herbaceous in a habitat can be used as an indicator of disturbance. Each herb species has a different tolerance level to changes in environmental conditions (da Silva et al. 2020; Jhariya & Singh 2021). Herbs can also play an essential role in an area because they can increase biomass (Khan et al. 2020). Furthermore, some species have the potential for phytoremediation (da Silva et al. 2020). Many herbaceous species also have high potential as sources of food and medicine for the community (Hakim 2015; La Rosa et al. 2021), as biopesticides (Saripah et al. 2020), as refugia (Maisyaroh 2014; Sutriono et al. 2019; Abidin et al. 2020), and as exotic plants (Khan et al. 2020). Herbs can also be used as alternative plants for reforestation other than trees (Khan et al. 2020). Herb abundance correlates with higher biomass, carbon storage, and CO2 mitigation (Khan et al. 2020). The number of *Gumuk* scattered randomly in Jember makes it possible to have a relatively complex diversity of herbs.

This study aims to explore the potential of herbs in the *Gumuk* ecosystem. This study begins with mapping the spatial distribution of *Gumuk* in the Ledokombo district to see the number and distribution of *Gumuk*. The spatial distribution of *Gumuk* then used as the basis for sampling herbs. The areas were grouped into three sampling areas based on the type of land use, namely mixed gardens, sand mining, and stone mining. The diversity of herbs was analysed for each kind of land use to see the dynamics of biodiversity in the changing landscape of *Gumuk*.

#### MATERIALS AND METHODS Study Site

This research was conducted from January to March 2021 in the Ledokombo District, Jember Regency, East Java. This district has an area of 57.03 km<sup>2</sup> and consists of 10 villages. Ledokombo is one of the districts in Jember which is close to Mount Raung, so the distribution of *Gumuk* in this area is quite large. Ledokombo has an altitude of 370 m above sea level ( $8^{\circ}07'54.2"$  S  $113^{\circ}52'42.5"$  E) and the average rainfall is 254 mm per year. In Ledokombo District, various land- use types represented all *Gumuk* land uses in Jember Regency. Community empowerment activities in the social and economic have been productive in the last ten years. The Ledokombo community declared their territory as the *Ledokombo Learning Tourism Village* (Hang 2020) to pioneer *Gumuk* conservation efforts.

# Distribution and Determination of Gumuk, Sampling Area, and Vegetation Survey

Manuscript is divided using the numbered sections. Authors should divide the manuscript into clearly defined and numbered sections. Second level section numbering is done automatically; following the upper level's number. Use this numbering also for internal cross-referencing: do not just refer to the text. Any subsection should be given a brief heading.

The distribution of the *Gumuk* was mapped using SAGA GIS (Conrad et al. 2015) and ArcGIS (Esri, USA). The determination of the *Gumuk* was conducted by classifying the landform using the TPI (Topographic Position Index) method, which measures the difference elevation at the midpoint and the average height of the surroundings at a certain radius. Moreover, the determination was continued according to the classification of Van Zuidam (Zuidam & Cancelado 1979), that the topography with a slope level of 8 -13% and a height difference of 25-75 m is a category of undulating land topography/sloping hills. Based on that determination, the type of the *Gumuk* ranged from 10-50 m in height, and the area is >1 ha.

The Gumuk distribution map was then used as a reference in vegetation sampling. The sampling area is divided into three land-use locations: mixed garden, sand mining, and stone mining. Gumuk with diverse garden is *Gumuk* that is currently used for plantations, dominated by certain types of plantation crops, and some are interspersed with seasonal crops. Gumuk with sand mining is Gumuk which is presently used for sand and gravel mining. Moreover, Gumuk with stone mining is Gumuk used for block stones and stone plates mining. The vegetation survey was carried out by making plots 2x2 m (Wijana 2014). Each plot counts the species found and records the abiotic parameters. The Sampling point of Gumuk was determined by purposive sampling according to the number of village representation and the type of land use. Fifty Gumuk became the sampling area, the number was more than 30% of the total samples. Thirty samples of *Gumuk* for a mixed garden, ten for sand mining, and ten for stone mining. The total number of plots is 100, wherein each Gumuk two plots are assigned. Species found in sample plots were identified using Flora of Java (Becker & Brink 1965) and The Mountain Flora of Java (Van Steenis 2006).

## Data Analysis

The analysis of the *Gumuk* distribution map is carried out by counting the number of *Gumuk* in each village. The Important Value Index (IVI) is calculated from the sum of the Relative Density (KR) and Relative Frequency (FR) (Mueller-Dombois & Ellenberg 1974). Dominance Index Index (D), Simpson's Index (D'), Shannon Wiener Diversity Index (H'), and Index of Evenness (E) were analyzed using PAST (Paleontological Statistics), ver. 3.22 (Hammer 2001). Vegetation data from three sampling areas were then compared.

## **RESULTS AND DISCUSSION**

## Gumuk Distribution in Ledokombo District

The GIS mapping showed 136 *Gumuk* in Ledokombo district and spread over ten villages (Figure 1).

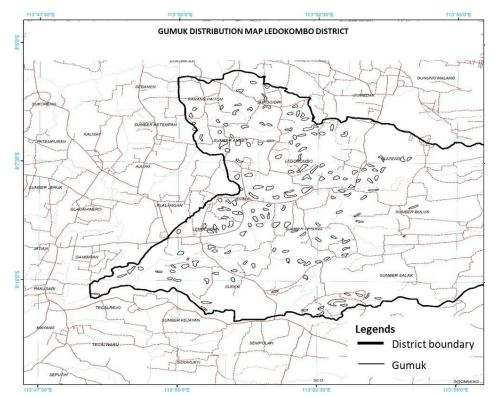


Figure 1. Gumuk distribution map in Ledokombo District.

The total area of those *Gumuk* was 222.80 ha. A total of 50 *Gumuk* were used as sampling areas. The villages with the highest *Gumuk* distributions and the highest area were Ledokombo village, Lembengan village, and Suren village (Figure 2).

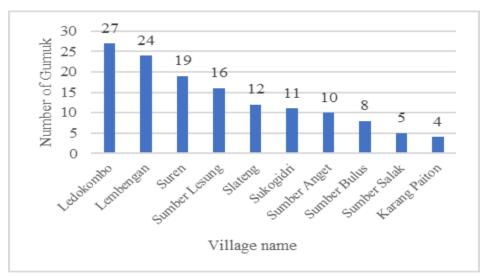


Figure 2. Number of Gumuk in each village in Ledokombo District.

The land use of *Gumuk* in Ledokombo village and Lembengan village was dominated by the mixed garden with various plantation commodities, such as Sengon (*Albizia chinensis*), Mahogany (*Swietenia ma*- hagoni), Papaya (Carica papaya), Banana (Musa sp.), White Teak (Gmelina arborea), Balsa (Ochroma lagopus), Bamboo (Bambusa sp.), and Coffee (Coffea sp.). Several Gumuk in these two villages are also used for sand mining; some showed intense mining activities with a large mining area. Sand mining activities use heavy and large-scale equipment and employ many workers. The use of these heavy equipments accelerate the process of land degradation and loss of vegetation. Gumuk in Suren Village is dominated by stone mining, namely stone blocks and stone slabs. Suren village is famous for having the best slab mining products compared to other areas in Jember Regency. Stone mining activities are still carried out traditionally. The distribution of Gumuk by land use type is shown in Figure 3.

## Herbaceous Diversity in Ledokombo District

A total of 120 herbs consisting of 49 families were found in all types of *Gumuk*. The ten most commonly found families are Asteraceae (14 species), Poaceae (10 species), Lamiaceae (9 species), Cyperaceae (6 species), Rubiaceae (5 species), Amaranthaceae (5 species), Pteridaceae (4 species), Zingiberaceae (4 species), Commelinaceae (3 species), and Oxalidaceae (3 species). Asteraceae is a family that has a high species diversity that can live in various habitats; this family has essential benefits as food providers, medicine, and ornamental plants, as well as the Lamiaceae family (Michel et al. 2020; Saini et al. 2020; Garcia-Oliveira 2021; Kurniawan et al. 2022). Even some Asteraceae have a high potential for new functional foods (Garcia-Oliveira 2021; Kurniawan et al. 2022). Asteraceae ac dominance was also reported on herbaceous dynamics in urban areas in India (Khan 2020), also became the family with the highest IVI value

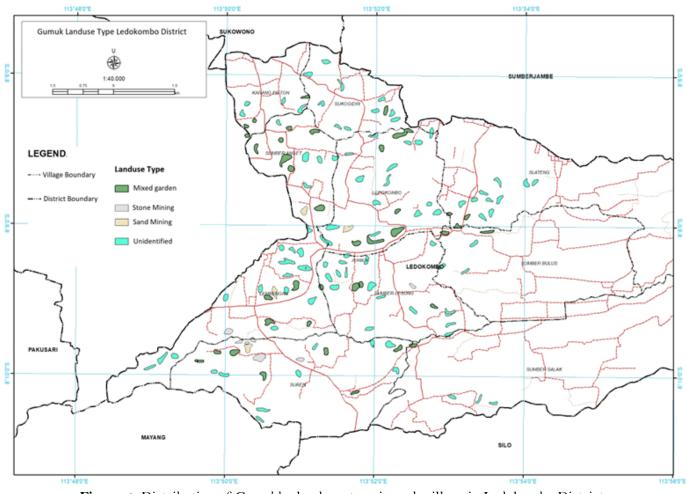


Figure 3. Distribution of Gumuk by land use type in each village in Ledokombo District.

in the Savannas in Padar and Komodo Islands (Sutomo 2020). This weed dispersal strategy is strongly influenced by geographical conditions (Dematteis et al. 2019), natural seed dispersal by wind also contributes to the breeding and spread of this weed at the landscape level (Mao et al. 2022).

Based on land use type, *Gumuk* with mixed gardens showed the highest species diversity (109 species, 49 families) compared to sand mining (46 species, 27 families) and stone mining (48 species, 25 families) (Figure 4). There is a significant difference in species diversity between mixed gardens and the other two types of land use. In the mining area, sand and rock excavation show almost the same diversity of species and families. However, the *Gumuk* material in the two mining areas are quite different; artificial influences are more dominant in the presence of plants. Landscape changes tend to be dominated by disturbances caused by human activities. It is clear that land cover changes are mainly caused by direct human use through agriculture, grazing, forestry, and development (Indrawan et al. 2007; Pearson 2022).

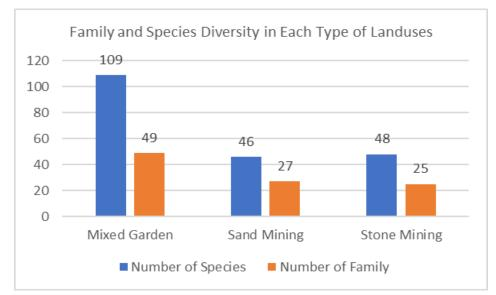


Figure 4. Family and species diversity in each type of land uses in Ledokombo District.

The highest Important Value Index (IVI) in the mixed garden was *Digitaria sanguinalis* (L.) Scop. (26.54%), *Commelina erecta* (14.72%), and *Oplismenus undulatifolius* (10.40%). While in sand mining, the species with the highest Important Value Index (IVI) was *C. erecta* (17.56%), *D. sanguinalis* (L.) Scop. (13.95%), and *Drymaria cordata* (13.34%). Furthermore, the highest Important Value Index (IVI) in stone mining was *D. sanguinalis* (L.) Scop. (20.74%), *Alternanthera sessilis* (L.) R. Br. ex D (12.57%), and *Chromolaena odorata* (12.36%) (Table 1). The IVI can describe the role of a species in the ecosystem; the high IVI indicates that the species greatly affects the stability of the ecosystem (Fachrul 2007; Wijana 2014).

The *D. sanguinalis* (L.) Scop. was a species that have high dominance in all types of land use. This species belongs to the Poaceae family, which has a high tolerance for disturbance, is resistant to dry, hot, and highly competitive conditions, also known as an agricultural weed (Jones 2021; Kanupriya 2021). Dominance of *D. sanguinalis* (L.) Scop. was also reported in Wonogiri Indonesia (Solikhatun et al. 2019). This species contains phytotoxic substances that exhibit several types of bioactivities such as anti- inflammatory and antifungal (Kanupriya et al. 2021). Its

Landuse Type	Species	IVI (%)	
Mixed Garden	Digitaria sanguinalis (L.) Scop.	26.54	
	Commelina erecta	14.72	
	Oplismenus undulatifolius	10.4	
	Synedrella nodiflora	9.28	
	Peperomia pellucida	8.00	
Sand Mining	Commelina erecta	17.56	
	Digitaria sanguinalis (L.) Scop.	13.95	
	Drymaria cordata	13.34	
	Eleusine indica	12.19	
	Perilla frutescen	10.49	
Stone Mining	Digitaria sanguinalis (L.) Scop.	20.74	
	Alternanthera sessilis (L.) R. Br. ex D	12.57	
	Chromolaena odorata	12.36	
	Tithonia diversifolia	10.4	
	Commelina erecta	9.3	

Table 1. The Five Highest Important Value Index (IVI) for each land-use type in Ledokombo District

high distribution and abundance could be utilized to explore its benefit and reduce its role as a weed. Meanwhile, *C. erecta* has the highest IVI in sand mining and ranks second in mixed gardens. This species also has a high adaptability and can be used as an environmental parameter to see the level of pollution (Tongo et al. 2021).

In addition to *D. sanguinalis* (L.) Scop and *C. erecta*, the species with the highest IVI values in the three landuses were quite varied, landuse differences being the main factor. However, other species that have a high IVI are dominated by Asteraceae, such as *Synedrella nodiflora*, *Chromolaena odorata*, *Tithonia diversifolia*, these three species were found in all types of landuse. Asteraceae is known as a family that has a high variety of species and spreads in almost every type of habitat.

The Dominance index (D) in mixed gardens, sand mining, and stone mining shows almost similar values (0.07, 0.07, and 0.07) (Table 2). The dominance index ranges from 0 - 1; the smaller the value indicates the absence of a dominating species, while the closer to 1 indicates the dominance of certain species in an ecosystem (Odum 1971). The three land-use types show species dominance in the low category, which means that no particular species dominate in the three land-use types.

The Simpson Index (D') in three types of Gumuk land use showed the same value (0.92) (Table 2). This indicates that the complexity of the community in the Gumuk ecosystem is relatively high (Odum 1971). Likewise, the Shannon Wiener index (H') showed the same value for the three types of Gumuk (>3) (Table 1), which indicates that the species diversity of herb in the Gumuk ecosystem is in the high category (Odum 1971). The difference in land use types does not affect the diversity of herbaceous species; even though the ecosystem is disturbed, it still has a relatively wide variety of species. This is also supported by another report that the stability of herb composition was shown to be related to species richness before disturbance (Kermavnar et al. 2021). Before the disturbance, Gumuk was initially used for plantations and the plant diversity was quite complex. Even though there are mining activities, it is possible that the plant species could still survive.

Abiotic parameters (Table 3) in each land use type also show slight differences; the difference is quite visible in light intensity. In mixed gardens, the light intensity is lower due to the tree stands. Soil humidity in mixed gardens is higher than the two landuses, this soil moisture will determine the availability of water in the soil for plant growth. Several

J. Tropical Biodiversity and Biotechnology, vol. 08 (2023), jtbb77888

<b>Table 2</b> . Diversity index for each type of land use in Ledokombo District.					
Diversity Index	Mixed Garden	Sand Mining	Stone Mining		
Dominance (D)	0.07	0.07	0.07		
Simpson_(1-D)	0.92	0.92	0.93		
Shannon (H)	3.25	3.03	3.18		
Evennes (eH/S)	0.23	0.45	0.50		

	Table 2. Diversity	v index fo	or each tv	pe of land	l use in	Ledokomł	o District
--	--------------------	------------	------------	------------	----------	----------	------------

Abiotic Parameters	Mixed Garden	Sand Mining	Stone Mining
Temperature (°C)	$29.09 \pm 2.76$	$26.68 \pm 3.04$	$29.29 \pm 2.20$
Humidity (%)	$78.58 \pm 6.50$	$80.40 \pm 4.16$	$74.71 \pm 5.99$
Soil pH	$6.30 \pm 0.35$	$6.43 \pm 0.49$	$6.76 \pm 0.16$
Soil Moisture (%)	$69.77 \pm 14.06$	$53.00 \pm 23.35$	$45.57 \pm 21.66$
Light Intensity (Lux)	$5737.60 \pm 5502.44$	$12390.00 \pm 6606.24$	$11147.14 \pm 5727.46$

families were noted to have significance on soil moisture and pH (Irakiza et al. 2022). The large number of stands in the mixed garden causes low light intensity, this makes the high soil moisture in this area higher than the others. These abiotic parameters were taken from each observation plot in the morning, afternoon, and evening.

Evenness index (E) showed different values in the three types of land use. The mixed garden was 0.23, sand mining was 0.45, and stone mining was 0.50. The evenness of species was in a low category in the diverse park, while in sand mining and stone mining, the evenness of species is in the moderate category. Evenness index value (E) ranged between 0 - 1. The value closer to 1 indicates that all species have an even abundance (Odum 1971; Magurran 1988).

## **CONCLUSIONS**

There are 136 *Gumuk* in Ledokombo District; Ledokombo, Lembengan, and Suren villages have 51% of the total *Gumuk* in Ledokombo District. In mixed gardens, 109 species were found, indicating that herb diversity was twice as great as that of sand mining (46 species) and rock mining (48 species). The *D. sanguinalis* (L.) Scop. has highest IVI value in two types of *Gumuk*, including mixed gardens (26.54%) and stone mining (20.74%). While in sand mining, the highest IVI is *C. erecta* (17.56%). The Dominance index in the three types of *Gumuk* showed low category. The complexity of the herb community in the *Gumuk* ecosystem can be categorized as high (D' = 0.9), as well as the level of species diversity (H' > 3). Meanwhile, the evenness level of herbaceous species in the mixed gardens (E = 0.2) was lower than in sand mining (E = 0.4) and stone mining (E = 0.5). It is essential to continuously observe changes in vegetation composition to identify demographic patterns and impacts of changes to the *Gumuk* landscape.

#### **AUTHOR CONTRIBUTION**

WM, LH, JB, and SDT drafted the concept and developed the methodology; WM and LH collected the data; WM, LH, and JB were responsible for vegetation analysis and species verification; SDT was responsible for analysing and reviewing maps; WM wrote and edit the manuscripts; LH, JB, and SDT finalised the manuscripts.

## ACKNOWLEDGMENTS

We are thankful to The Indonesian Ministry of Religion that supported this study through the 5000 Doctoral Program (SK PPK No. 4832 30 August 2019).

## **CONFLICT OF INTEREST**

This research was conducted as an effort to conserve *Gumuk*, but to develop a strategy for *Gumuk* conservation one has to deal with the personal interests of the local community as the owner of *Gumuk*.

#### REFERENCES

- Abidin, Z. et al., 2020. Refugia effect on arthropods in an organic paddy field in Malang District East Java Indonesia. *Biodiversitas*, 21(4), pp.1415-1421. doi: 10.13057/biodiv/d210420
- Becker, C.A. & Brink, B., 1965. Flora of Java (Spermatophytes only) Volume II. Groningen, Nordhoff.
- Bemmelen, R.W.V., 1949. The Geology of Indonesia Vol. IA: General Geology of Indonesia and Adjacent Archipelagos. Government Printing Office, The Hague, pp.545-657.
- Conrad, O. et al., 2015. System for Automated Geoscientific Analyses (SAGA) v. 2.1.4. *Geoscientific Model Development*, 8, pp.1991-2007. doi: 10.5194/gmd-8-1991-2015
- da Silva, I.C.B. et al., 2020. Spatial variation of herbaceous cover species community in Cu-contaminated vineyards in Pampa biome. *Environmental Science and Pollution Research International*, 27(12), pp.13348–13359. doi: 10.1007/s11356-020-07851-zs
- Dematteis, B., Maria, S.P. & Juan, P.C., 2019. The Evolution of dispersal traits based on on diaspore features in South American populations of *Senecio madagascariensis* (Asteraceae). *Australian Journal of Botany*, 67(4), pp.358-366. doi: 10.1071/BT18177
- Fachrul, M.F., 2007. Metode sampling bioekologi. Bumi Aksara, Jakarta.
- Garcia-Oliveira P. et al., 2021. Traditional plants from Asteraceae family as potential candidates for functional food industry. *Food & Function*, 12(7), pp.2850-2873. doi: 10.1039/d0fo03433a.
- Gustafson, E.J., 2002. Simulating Changes in Landscape Pattern, in: S.E. Gergel and M.G. Turner (Eds.), Learning Landscape Ecology: a Practical Guide to Concept and Techniques. Springer, Chapter 5. pp. 49-61
- Hakim, L., 2015. Rempah dan herba kebun pekarangan rumah masyarakat: Keragaman, Sumber Fitofarmaka dan Wisata Kesehatan-kebugaran. Dandra Pustaka Indonesia, Yogyakarta.
- Hammer, Ø., Harper, D.A.T. & Ryan, P.D., 2001. PAST: paleontological statistics software package for education and data analysis. http:// palaeo-electronica.org/2001\_1/past/issue1\_01.htm
- Hang, L., 2020. Melihat Kembali Strategi Komunitas Tanoker. Buletin Tanoker, VI edition, Jember.
- Hasan, S.S. et al., 2020. Impact of land-use change on ecosystem services: A review. *Environmental Development*, 34, 100527. doi: 10.1016/j.envdev.2020.100527.
- Horvath, Z., 2019. Habitat Loss Over Six Decades Accelerates Regional and Local Biodiversity Loss Via Changing Landscape Connectance. *Ecology Letters*, 22, pp.1019–1027. doi: 10.1111/ele.13260
- Ikhsan, F.A. et al., 2019. The hazard of change landscape and hydrogeology zone south karst mountain impact natural and human activity in Region Jember. *IOP Conference Series: Earth and Environment Sci*ence, 243, 012036. doi: 10.1088/1755-1315/243/1/012036
- Indrawan, M., Primack, R.B., Supriatna, J., 2007. *Biologi Konservasi*. Yayasan Obor Indonesia, Jakarta.
- Irakiza, R. et al., 2022. Environmental and Management Factors That Influence Commelina Species in Selected Agro-Ecological Zones in Western Kenya. *American Journal of Plant Sciences*, 13, pp.884-911. doi: 10.4236/ajps.2022.136059

- Jhariya, M.K. & Singh L., 2021. Herbaceous diversity and biomass under diferent fire regimes in a seasonally dry forest ecosystem. *Environment, Development and Sustainability, Springer*, 23, 2021, pp.6800–6818. doi: 10.1007/s10668-020-00892-x
- Jones, E.A.L., Contreras, D.J. & Everman, W.J., 2021. Chapter 9 Digitaria ciliaris, Digitaria ischaemum, and Digitaria sanguinalis, In: Chauhan BS (Ed.). Biology and Manajement of Problematic crop weed species, pp.173-195. doi: 10.1016/B978-0-12-822917-0.00014-8
- Kanupriya et al., 2021. Medicinal potential of *Digitaria*: an overview. Journal of Pharmacognosy and Phytochemistry, 10(1), pp.1717-1719.
- Kermavnar, J. et al., 2021. Post-harvest forest herb layer demography: general patterns are driven by pre-disturbance conditions. *Forest Ecology and Management*, 491, 119121. doi: 10.1016/ j.foreco.2021.119121
- Khan, N. et al., 2020. Herbaceous dynamics and CO2 mitigation in an urban setup—a case study from Chhattisgarh India. *Environmental Science and Pollution Research*, 27, pp.2881–2897. doi: 10.1007/ s11356-019-07182-8
- Kurniawan, B., Purnomo & R.S. Kasiamdari, 2022. Diversity, Abundance, and Traditional Uses of Asteraceae Species in Mount Bisma, Dieng Plateu, kejajar Wonosobo Central Java. *Journal of Tropical Biodiversity and Biotechnology*, 7(1), jtbb66953. doi: 10.22146/jtbb.66953.
- La Rosa, A. et al., 2021. Ethnobotany of the Aegadian Islands: safeguarding biocultural refugia in the Mediterranean. *Journal of Ethnobiology and Ethnomedicine*, 17, 47. doi: 10.1186/s13002-021-00470-z
- Magurran, A.E., 1988. *Ecological Diversity and Its Measurement*. Princeton University Press, New Jersey, 1988, pp.1-47.
- Maisyaroh, W., 2014. Pemanfaatan tumbuhan liar dalam pengendalian hayati. UB Press, 2014.
- Maisyaroh, W. et al., 2021. Bird Diversity in the *Gumuk* Ecosystem in Jember. *IOP Conference Series: Earth and Environmental Science*, 886, 012046. doi: 10.1088/1755-1315/886/1/012046
- Mao, R. et al., 2022. Wind dispersal of seeds of *Parthenium hysterophorus* L. (Asteraceae) contributes to its steady invasion and spread. *Austral Ecology: A Journal of Ecology in the Southern Hemisphere*, 47 (4), pp.791-803. doi: 10.1111/aec.13159
- Michel, J., Abd Rani, N.Z. & Husain, K., 2020. A review on the potensial use medicinal plant from Asteraceae and Lamiaceae plant family in cardiovascular diseases. *Frontiers in Pharmacology*, 11, 852. doi: 10.3389/fphar.2020.00852
- Mueller-Dombois, D. & Ellenberg, H., 1974. *Aims and Methods of Vegetation Ecology*. John Willey and Sons, New York.
- Newbold, T. et al., 2020. Global effects of land use on biodiversity differ among functional groups. *Functional Ecology*, 34(3), pp.684-693. doi: 10.1111/1365-2435.13500
- Odum, E.P., 1971. Fundamental of Ecology, Ed. 3. Oxford University Press, New York.
- Pearson, S.C., 2022. Lanscape patterns from organism- based perspectives, In: Gergel SE, Turner MG (Eds.). Learning Landscape Ecology (A Practical Guide to Concepts and Technique). Springer- Verlag, New York. pp.187-198.
- Saini, I., Chauhan, J. & Kaushik, P., 2020. Medicinal value of domiciliary ornamental plants of the Asteraceae family. *Journal of Young Pharmacists*, 12(1), pp.3-10. doi: 10.5530/jyp.2020.12.2

- Saripah, B. et al., 2020. Zingiberaceae essential oils as a potential biopesticide for cocoa pod borer, Conopomorpha cramerella Snellen, In: Niogret J, Sanchez V, Marelli J-P (Eds.). Proceedings of an Asia-Pacific Regional Cocoa IPM Symposium, Australian Centre for International Agricultural Research, Canberra, pp.35-40.
- Solikhatun, I., Maridi & Budiastuti S., 2019. Analisis vegetasi penutup lantai (Lower Crop Community- LCC) di kawasan sabuk hijau Waduk Serbaguna Wonogiri. *Seminar Nasional Pendidikan Biologi* dan Saintek (SNPBS) ke-IV, pp.354-363.
- Sutomo, S., 2020. Vegetation Composition of Savanna Ecosystem as a Habitat for The Komodo Dragon (Varanus komodoensis) on Padar and Komodo Islands, Flores East Nusa Tenggara Indonesia. Journal of Tropical Biodiversity and Biotechnology, 5(1), pp.10-15. doi: 10.22146/jtbb.48280.
- Sutriono, Purba E. & Marheni, 2019. Insect management with refugia plant in upland rice (Oryza sativa L.). *IOP Conference Series: Earth and Environmental Science*, 260, p. 012138. doi: 10.1088/1755-1315/260/1/012138
- Tongo, I., et al., 2021. Levels, bioaccumulation and biomagnification of pesticide residues in a tropical freshwater food web. *International Journal of Environmental Science and Technology*, 19(3), pp.1467-1482. doi: 10.1007/s13762-021-03212-6
- Turner, M.G., Robert, H.G. & Robert, V.O., 2001. Landscape Ecology in Theory and Practice: Pattern and Process. Springer-Verlag: New York.
- Van Steenis, C.G.G.J., 2006. *Flora Pegunungan Jawa*. LIPI Press, Jakarta. Wijana, N., 2014. *Metode analisis vegetasi*. Plantaxia, Yogyakarta.
- Zuidam, R.A.V. & Cancelado, F.I.V.Z., 1979. ITC Textbook of Photo-Interpretation, Vol. VII, Use of Aerial Detection in Geomorphology and Geographical Landscape Analysis, Chapter 6, in Terrain Analysis and Classification Using Aerial Photographs: a Geomorphological Approach. International Institute for Aerial Survei and Earth Science (ITC).